# The economic effects of algal blooms in the Lake Champlain basin

Matthew Reale-Hatem

# Outline

- Research questions
- Circular flow model
- Social Accounting Matrix
- CGE Model/Aggregation in GAMS

Connection to land use and

phosphorus

- General conclusions and discussion
- Future directions

# Research questions

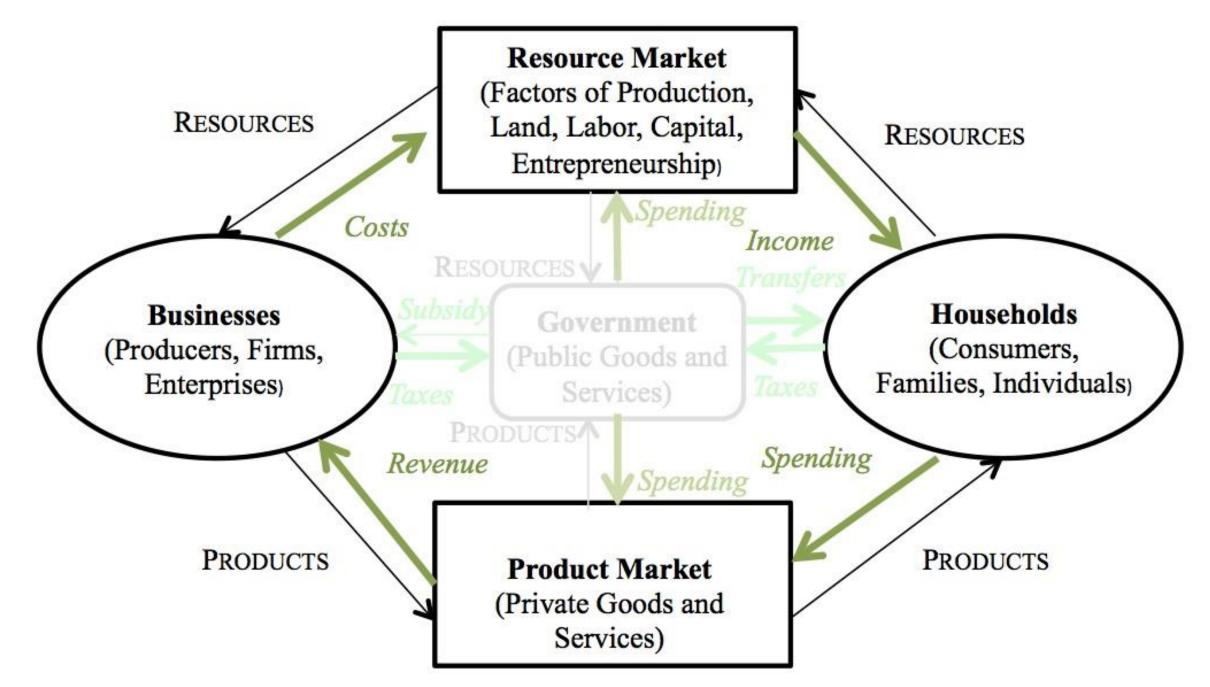
• Over time, what will be the economic repercussions of the changes in land

use necessary to reduce algal blooms in the Lake Champlain basin?

• Could a system of taxes and subsidies adequately address potential

negative externalities occurring from disproportionate non point source

phosphorus runoff?



https://econeducation.files.wordpress.com/2011/10/circular-flow-model1.jpg

	Firms	HHs	Inv	Gov	Foreign	Total
Firms HH	200	150	40	20	-10	$\frac{200}{200}$
Saving Government Foreign		20 30		10	10	40 30 0
Total	200	200	40	30	0	

# CGE model in GAMS software

Declare parameters

• Equations

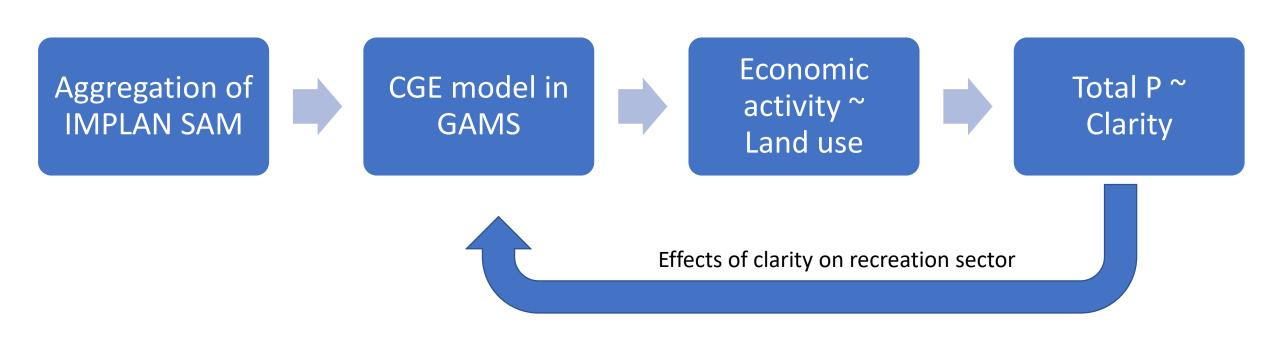
Variables

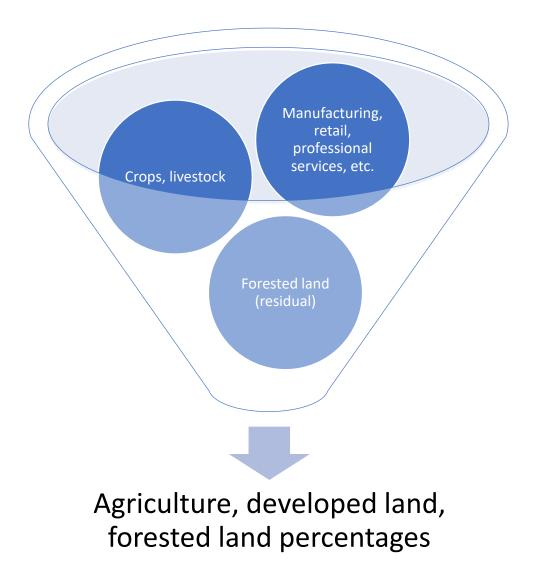
Objective function

• Constraints

Solve statement

# Approach





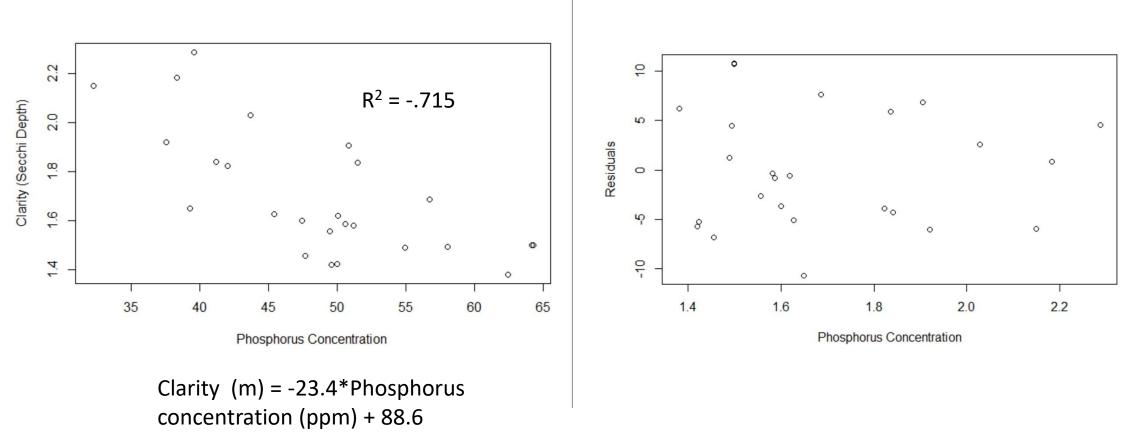
#### Assumptions

• Economic activity is proportional

to the percentage of land used in

agriculture and developed sectors

• All remaining land is forested



#### Model Discussion

- "Developed" category is very broad
- Pop. growth affects developed land use and in turn phosphorus
- Model treats NY and VT as one giant reservoir
- Supply-constrained agricultural side

### Future Directions

- Empirical model of elasticity of land use as it relates to economic activity
- Agent based model (fluctuations around growth path)
- Effects of climate change: population growth, increased agricultural yield
- Lake recreation sector?

# Acknowledgements

A huge THANK YOU to:

- Bill Gibson
- Everyone on the BREE and CWDD team
- Coworkers and friends





VERMONT





reme Events in the Lake Champlain Basin